

## FIELD NOTES Illinois State Geological Survey

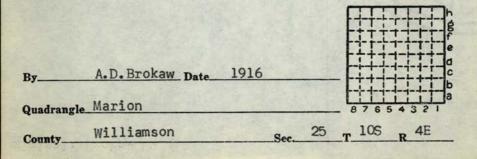
(0925)

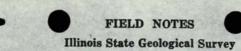
September 5, 1916 Traumeel's\* mine - elevation 415' ± 10'.

Top of hill 100 yards N. of N. turn in road in N. edge of Stonefort, 585'. Blackman's coal about 485'. Check Stonefort 420', corrected 415'.

Top of sandstone on S. slope 545'.

(\* Not sure of spelling. EWM 1/19/65)





.cl Sec.25-10S-4E Williamson county, Harrisburg Quadrangle #4. Oct.17, 1939.

> Stonefort coal bed in ravine below mine. (Wise Ridge)

> > 24" Coal

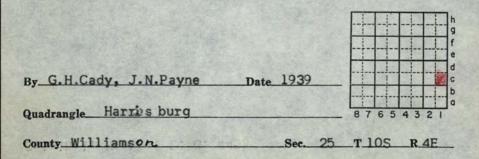


1" Clay band 2" Coal 6" Clay band

12" Coal

XX

X The 6" clay band black or dark gray poorly laminated to structural clay, fairly hard.



## FIELD NOTES Illinois State Geological Survey

June 10, 1954.

2c W. side of road cut, NW of Stonefort. Outcrop of black coaly shale W. of road and about 20-25' below this horizon 2 abandoned drifts? with coal present on dumps.

By H.B.Stonehouse &		Date 1954		
Quadrangle		Date	87654321	
County	Williamson	Sec. 25	T 10S R LE	