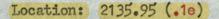
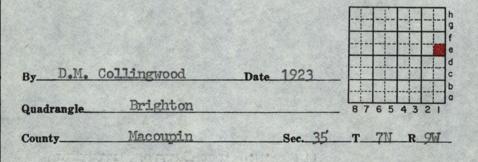


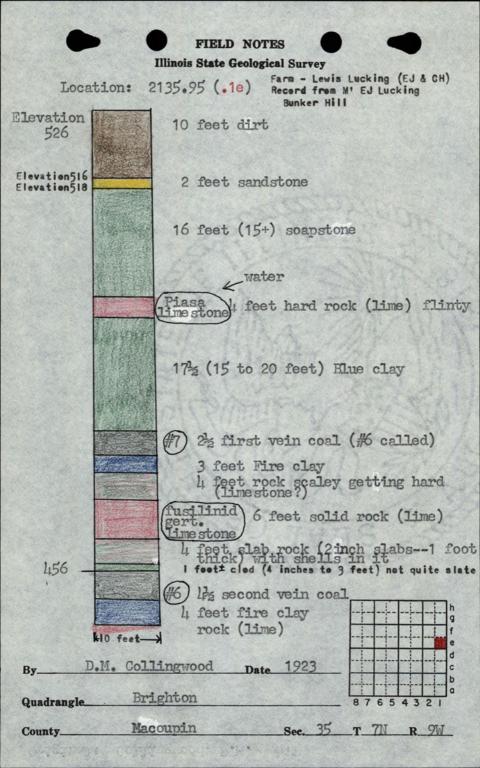
FIELD NOTES Illinois State Geological Survey



Top of shaft Elevation 525.8

	3 feet	rock	
	2 1960	LOCK	
	1-3 feet	clod	80 feet to bottom
	4-7 feet	coal	
(NB <sub>1</sub> c	first vein 2/3 way do & E Lucking Fund Fusilinas :	Service St	feet about
MB2 had a m woods north	ine 100 feet <b>d</b> a n on Big Four ' with whi		
Ben Herman an old mine		south on	Big Trail had

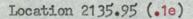




	• • • Illinoi	FIELD NOT is State Geologi		-		
Location: 2135.95 (.1e)						
Top of shaft 526			Ed Lucking service garage in			
EM	ne 526 feet		Bunker Hill			
70 feet to top of les feet coal 2-3 1 6	(10 feet	dirt	Pitch northeast, very slight			
	2 feet	sandstone				
	15 feet	soapstone				
	4 feet	"flint ro				
	15 feet	Bluish cl				
	2/2 feet	First vein of coal "No. 6" = No. 7				
	2-3 feet	Fire clay				
	4 feet	Rock slab "scaly"	k slabby, (compare Limestone?) aly" e rock, solid b rock, 2 to 4 inches to 1 foot ck, with "oyster shells"			
	6 feet	Lime rock				
	4 feet					
	12 inches	clod±, 4 :	inches to 3 feet, (tep = drift			
No. 5? No. 6 DM	lt feet	coal, ±; Fireclay		) 1½ feet± Blacksmith 3 feet		
Pr D	M. Collingan	Lime rock	1022	h g f e d c		
byb						
Quadrang				87654321		
County	Macoupi	n		<u>T 7N R 9W</u>		



FIELD NOTES **Illinois State Geological Survey** 




Mine

## 80 feet to coal -- coal 4 to 7 feet thick

Ford Service Station Information at Chardware store C & E Lucking

At Bunker Hill was a first vein above, @ 2/3 way down.





## FIELD NOTES Illinois State Geological Survey

August 30, 1928

.1b II

East side of next creek east from Honey\_cut Branch, 1/4 mile north of County line. III Typical micaceous sandy shale, sandstone, and a little limy sandstone, - exposures 20' high. VII

McLeansboro.

Abandoned shaft mine on road 1/2 mile north.

